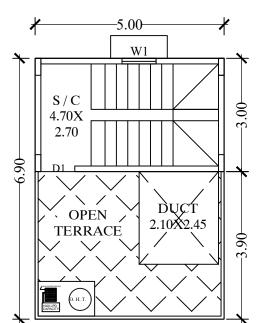
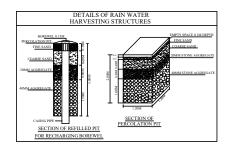


2.10X1.20 2.10X1.20 PROPOSED GROUND PROPOSED TYPICAL FIRST & SECOND FLOOR PLAN FLOOR PLAN



PROPOSED TERRACE FLOOR PLAN



PROPOSED STILT **FLOOR PLAN**

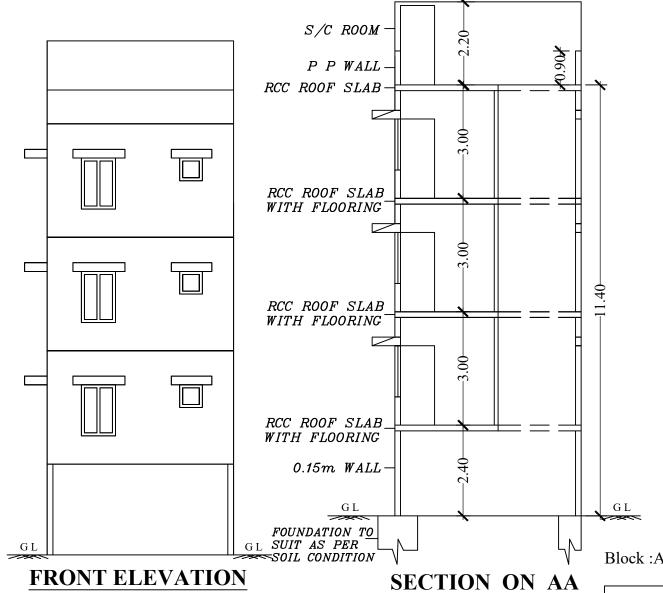
PARKING

-2.50-

8.5 M ROAD

RWH()

-6.00M-



Block Land Use

Category

Area (Sq.mt.)

13.75

13.75

0.00

14.63

Area

88.08 94.20

(Sq.mt.)

94.20

28.38

Tnmt (No.)

Reqd./Unit Reqd. Prop.

PROPERTY NO. 2977 **★** 6.00M → **★** PROPOSED/ BUILDING 8.5 M ROAD SITE PLAN SCALE = 1:200

Block : A (A)

Floor Name	Total Built Up Area (Sq.mt.)	Deductions (Area in Sq.mt.)			Proposed FAR Area (Sq.mt.)	Total FAR Area (Sq.mt.)	Tnmt (No.)
		StairCase	Duct	Parking	Resi.		
Terrace Floor	15.00	15.00	0.00	0.00	0.00	0.00	00
Second Floor	34.51	0.00	5.15	0.00	29.36	29.36	00
First Floor	34.51	0.00	5.15	0.00	29.36	29.36	00
Ground Floor	34.51	0.00	5.15	0.00	29.36	29.36	01
Stilt Floor	34.50	0.00	0.00	28.38	0.00	6.12	00
Total:	153.03	15.00	15.45	28.38	88.08	94.20	01
Total Number of Same Blocks :	1						
Total:	153.03	15.00	15.45	28.38	88.08	94.20	01

		-
SCHEDULE	OE	IOINERV.
SCHEDULE	$\mathbf{O}\mathbf{I}$	JOHNER 1.

BLOCK NAME	NAME	LENGTH	HEIGHT	NOS			
A (A)	D2	0.75	2.10	03			
A (A)	D1	0.97	2.10	03			
COLEDNIE OF IODERY							

SCHEDULE OF JOINERY:

BLOCK NAME	NAME	LENGTH	HEIGHT	NOS
A (A)	W2	1.20	1.20	03
A (A)	W	2.40	1.20	09

UnitBUA Table for Block :A (A)

FLOOR	Name	UnitBUA Type	UnitBUA Area	Carpet Area	No. of Rooms	No. of Tenement
GROUND FLOOR PLAN	SPLIT tenement	FLAT	88.07	77.63	2	1
TYPICAL FIRST, SECOND FLOOR PLAN	SPLIT tenement	FLAT	0.00	0.00	2	0
Total:	-	-	88.07	77.63	6	1

Approval Condition:

This Plan Sanction is issued subject to the following conditions:

1. Sanction is accorded for the Residential Building at 2938, SIR M VISVESHWARAIAH LAYOUT 1ST BLOCK, BANGALORE, Bangalore,

a). Consist of 1Stilt + 1Ground + 2 only. 2. Sanction is accorded for Residential use only. The use of the building shall not be deviated to any

3.28.38 area reserved for car parking shall not be converted for any other purpose. 4.Development charges towards increasing the capacity of water supply, sanitary and power main has to be paid to BWSSB and BESCOM if any.

5. Necessary ducts for running telephone cables, cubicles at ground level for postal services & space for dumping garbage within the premises shall be provided. 6. The applicant shall INSURE all workmen involved in the construction work against any accident

/ untoward incidents arising during the time of construction. 7. The applicant shall not stock any building materials / debris on footpath or on roads or on drains.

The debris shall be removed and transported to near by dumping yard. 8. The applicant shall maintain during construction such barricading as considered necessary to prevent dust, debris & other materials endangering the safety of people / structures etc. in

9. The applicant shall plant at least two trees in the premises.

10.Permission shall be obtained from forest department for cutting trees before the commencement

11.License and approved plans shall be posted in a conspicuous place of the licensed premises. The building license and the copies of sanctioned plans with specifications shall be mounted on a frame and displayed and they shall be made available during inspections. 12.If any owner / builder contravenes the provisions of Building Bye-laws and rules in force, the Architect / Engineer / Supervisor will be informed by the Authority in the first instance, warned in the second instance and cancel the registration if the same is repeated for the third time. 13.Technical personnel, applicant or owner as the case may be shall strictly adhere to the duties and responsibilities specified in Schedule - IV (Bye-law No. 3.6) under sub section IV-8 (e) to (k). 14. The building shall be constructed under the supervision of a registered structural engineer. 15.On completion of foundation or footings before erection of walls on the foundation and in the case of columnar structure before erecting the columns "COMMENCEMENT CERTIFICATE" shall be obtained 16.Drinking water supplied by BWSSB should not be used for the construction activity of the building. 17. The applicant shall ensure that the Rain Water Harvesting Structures are provided & maintained in good repair for storage of water for non potable purposes or recharge of ground water at all times having a minimum total capacity mentioned in the Bye-law 32(a). 18.If any owner / builder contravenes the provisions of Building Bye-laws and rules in force, the authority will inform the same to the concerned registered Architect / Engineers / Supervisor in the first instance, warn in the second instance and cancel the registration of the professional if the same

19. The Builder / Contractor / Professional responsible for supervision of work shall not shall not materially and structurally deviate the construction from the sanctioned plan, without previous approval of the authority. They shall explain to the owner s about the risk involved in contravention of the provisions of the Act, Rules, Bye-laws, Zoning Regulations, Standing Orders and Policy Orders of

20.In case of any false information, misrepresentation of facts, or pending court cases, the plan sanction is deemed cancelled.

Special Condition as per Labour Department of Government of Karnataka vide ADDENDUM (HosadaagiHoodike) Letter No. LD/95/LET/2013, dated: 01-04-2013 :

1.Registration of

is repeated for the third time.

Applicant / Builder / Owner / Contractor and the construction workers working in the construction site with the "Karnataka Building and Other Construction workers Welfare Board"should be strictly adhered to

2. The Applicant / Builder / Owner / Contractor should submit the Registration of establishment and list of construction workers engaged at the time of issue of Commencement Certificate. A copy of the same shall also be submitted to the concerned local Engineer in order to inspect the establishment and ensure the registration of establishment and workers working at construction site or work place. 3. The Applicant / Builder / Owner / Contractor shall also inform the changes if any of the list of

4.At any point of time No Applicant / Builder / Owner / Contractor shall engage a construction worker in his site or work place who is not registered with the "Karnataka Building and Other Construction workers Welfare Board".

Note:

1.Accommodation shall be provided for setting up of schools for imparting education to the children o f construction workers in the labour camps / construction sites. 2.List of children of workers shall be furnished by the builder / contractor to the Labour Department

3.Employment of child labour in the construction activities strictly prohibited. 4. Obtaining NOC from the Labour Department before commencing the construction work is a must. 5.BBMP will not be responsible for any dispute that may arise in respect of property in question. 6.In case if the documents submitted in respect of property in question is found to be false or fabricated, the plan sanctioned stands cancelled automatically and legal action will be initiated.

The plans are approved in accordance with the acceptance for approval by the Assistant Director of town planning (RR NAGAR) on date:05/03/2020 vide lp number: BBMP/Ad.Com./RJH/2384/19-20 to terms and conditions laid down along with this building plan approval.

Validity of this approval is two years from the date of issue.

ASSISTANT DIRECTOR OF TOWN PLANNING (RR NAGAR)

BHRUHAT BENGALURU MAHANAGARA PALIKE

COLOR INDEX

PLOT BOUNDARY ABUTTING ROAD PROPOSED WORK (COVERAGE AREA)

EXISTING (To be retained) EXISTING (To be demolished)

AREA STATEMENT (BBMP)	VERSION NO.: 1.0.11				
AREA STATEMENT (BBMI)	VERSION DATE: 01/11/2018	VERSION DATE: 01/11/2018			
PROJECT DETAIL:					
Authority: BBMP	Plot Use: Residential				
Inward_No: BBMP/Ad.Com./RJH/2384/19-20					
Application Type: Suvarna Parvangi	Land Use Zone: Residential (Main)				
Proposal Type: Building Permission	Plot/Sub Plot No.: 2938				
Nature of Sanction: New	Khata No. (As per Khata Extract): 2938				
Location: Ring-III	VISVESHWARAIAH LAYOUT 1ST				
Building Line Specified as per Z.R: NA					
Zone: Rajarajeshwarinagar					
Ward: Ward-130					
Planning District: 301-Kengeri					
AREA DETAILS:	•	SQ.MT.			
AREA OF PLOT (Minimum)	(A)	54.00			
NET AREA OF PLOT	(A-Deductions)	54.00			
COVERAGE CHECK	•	•			
Permissible Coverage area (75	•	40.50			
Proposed Coverage Area (63.8	•	34.50			
Achieved Net coverage area (63.89 %)	34.50			
Balance coverage area left (11	I.11 %)	6.00			
FAR CHECK		•			
Permissible F.A.R. as per zonir	, ,	94.50			
Additional F.A.R within Ring I a	. ,	0.00			
Allowable TDR Area (60% of P	,	0.00			
Premium FAR for Plot within Im	npact Zone (-)	0.00			
Total Perm. FAR area (1.75)		94.50			
Residential FAR (93.50%)		88.07			
Proposed FAR Area		94.19			
Achieved Net FAR Area (1.74	94.18				
Balance FAR Area (0.01)	0.32				
BUILT UP AREA CHECK					
Proposed BuiltUp Area		153.03			
Achieved BuiltUp Area		153.03			

Approval Date: 03/05/2020 4:51:59 PM

Payment Details

Cr No	Challan	Receipt	Amount (INR)	Pavment Mode	Transaction	Payment Date	Remark
Sr No.	Number	Number	Amount (int)	i ayınıcını iviode	Number	i ayineni Dale	Remark
1	BBMP/41823/CH/19-20	BBMP/41823/CH/19-20	689	Online	9869945629	02/17/2020	
l	BBINIF/4 1023/CI I/ 19-20 BBINIF/	DDIVIF/41023/CH/19-20	3DIVII /41023/CH/19-20 009 01		9009943029	10:34:26 AM	_
	No.	Head			Amount (INR)	Remark	
	1	Scrutiny Fee			689	_	

OWNER / GPA HOLDER'S SIGNATURE

OWNER'S ADDRESS WITH ID NUMBER & CONTACT NUMBER: C.R. GAYATHRI MURTHY NO. 10/1, 3RD MAIN ROAD, 2ND CROSS, VINAYAKANAGARA, BSK 1ST STAGE, BANCALORE

ARCHITECT/ENGINEER /SUPERVISOR 'S SIGNATURE Ranganath. H.C # jayanagar/n#556, , jayanagar BCC/E 🗸

PROJECT TITLE: PLAN SHOWING THE PROPOSED RESIDENTIAL BUILDING AT SITE NO. 2938, SIR M VISVESHWARAIAH LAYOUT 1st BLOCK, BANGALORE, **WARD NO. 130**

DRAWING TITLE: 627949789-16-02-2020 05-12-34\$_\$GAYATHRI MURTHY

SHEET NO: 1

153.03

Block USE/SUBUSE Details

Required Parking(Table 7a)

Type

Parking Check (Table 7b)

FAR &Tenement Details

Total:

Block Use

Residential

SubUse

Residential Bungalow 50 - 225

No.

(Sq.mt.)

Block SubUse

Bungalow

Area (Sq.mt.)

13.75

13.75

13.75

27.50

Deductions (Area in Sq.mt.)

StairCase Duct Parking

15.45

Reqd. Prop.

Block Structure

Bldg upto 11.5 mt. Ht.

1

FAR Area

(Sq.mt.)

Resi.

88.08

28.38

28.38

Block Name

A (A)

Vehicle Type

Block

Name

Car

Total Car

Total

TwoWheeler

Other Parking

Block

A (A)